Copyright statement

This presentation was prepared for use at the IBRU / Foley Hoag training workshop *Preparing for Third-Party Settlement of Boundary and Sovereignty Disputes* held in Paris on 14-16 November 2022.

The content of the presentation is copyright © of the author. The presentation may be used by workshop participants for non-commercial training purposes, subject to acknowledgement of the author and the workshop at which the presentation was originally made. All other uses of the presentation must be approved in advance by the copyright holder.

Questions concerning use of this presentation should be directed in the first instance to:

Liz Buxton, External Relations & Marketing Manager, IBRU,

Department of Geography, Durham University DH1 3LE, UK


Tel: +44 191 334 1965 • Fax: +44 191 334 1962 • Email: e.a.buxton@durham.ac.uk

Thank you.





Technical Support in Boundary Cases



Martin Pratt

bordermap consulting

Geographical intelligence for international boundary-making and dispute resolution

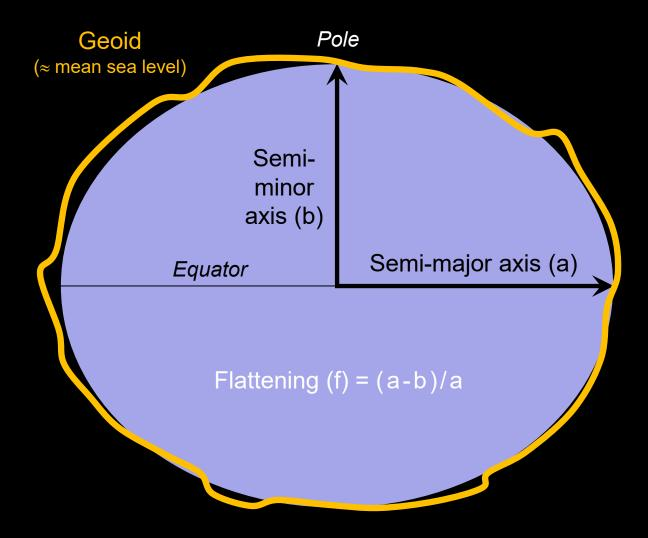
The importance of technical / geographical expertise

- Land boundaries are not just lines on maps; they run through real and often complex physical and human geographical landscapes.
- Coastal geography is always central to the determination of an "equitable solution" in maritime boundary delimitation.
- Imprecise definition of international boundaries can lead to future disputes.
- Not many lawyers or judges are expert geographers.
- The earth is neither flat nor round...

The earth is neither flat nor round



Modelling the earth: ellipsoids and datums



Local datums (origin at location on surface) e.g. ED 1950, Luzon, Easter Island Geocentric datums (origin at earth's centre of mass) e.g. WGS 84, NAD 83

Datums 101


- A geodetic datum spacifies the dimensions of the reference ellipsoid, and the origin and orientation of the coordinate system used to locate positions on the surface of earth.
- WGS84 is increasingly common today, but there are other geocentric datums and many local/regional datums still in use. There are also multiple coordinate systems and map projections.
- The latitude and longitude values of a point on the surface of the earth vary from datum to datum. Unless a datum is specified, you cannot be certain which point on the surface of the earth to which a set of coordinates is referring. Using the wrong datum can create an error of several hundred metres.

Datums 101

- A geodetic datum spacifies the dimensions of the reference ellipsoid, and the origin and orientation of the coordinate system used to locate positions on the surface of earth.
- WGS84 is increasingly common today, but there are other geocentric datums and many local/regional datums still in use. There are also multiple coordinate systems and map projections.
- The latitude and longitude values of a point on the surface of the earth vary from datum to datum. Unless a datum is specified, you cannot be certain which point on the surface of the earth to which a set of coordinates is referring. Using the wrong datum can create an error of several hundred metres.


Geographical expertise in boundary cases

- Geodesy
- Map interpretation and evaluation
- Imagery interpretation (and processing)
- Field surveys
- Geographic information management
- Geomorphology
- Hydrography
- Cartography



"Maps make good witnesses. In lawsuits over boundaries and land ownership, maps can testify with authority and conviction"

Mark Monmonier, *Drawing the Line:* Tales of Maps and Cartocontroversy



The ICJ's view on maps as evidence

Burkina Faso/Mali Judgment (1986), paragraphs 54-56

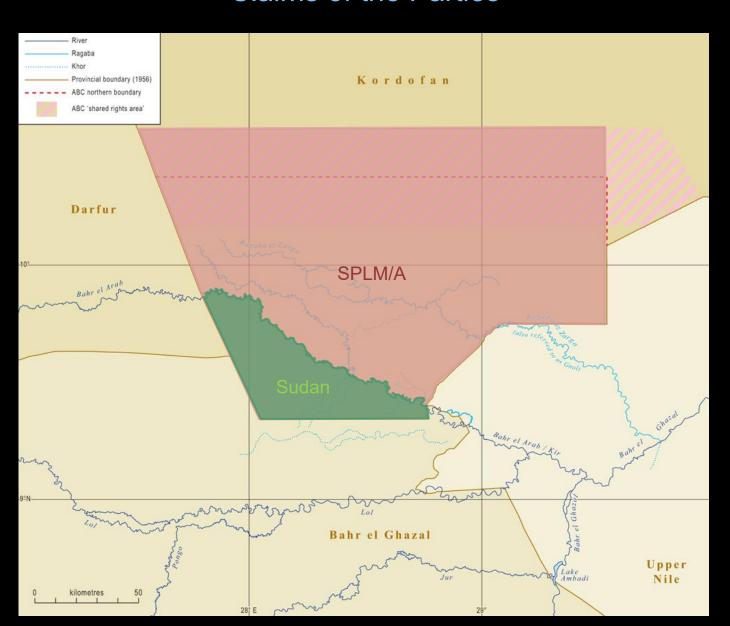
- By virtue solely of their existence, maps cannot constitute a territorial title.
- Maps may <u>acquire</u> such legal force if they fall into the category of physical expressions of the will of the State or States concerned, e.g. when maps are annexed to an official text.
- Except in this clearly defined case, maps are "only extrinsic evidence of varying reliability or unreliability which may be used, along with other evidence of a circumstantial kind, to establish or reconstitute the real facts."
- Some maps are born great, some achieve greatness and some have greatness thrust upon them (W. Shakespeare / J. Crawford)

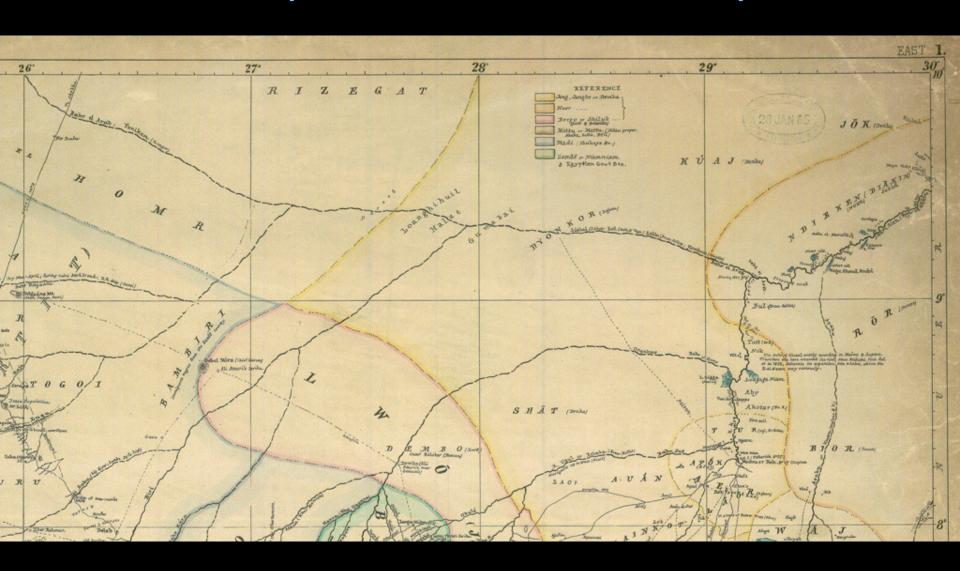
Overview

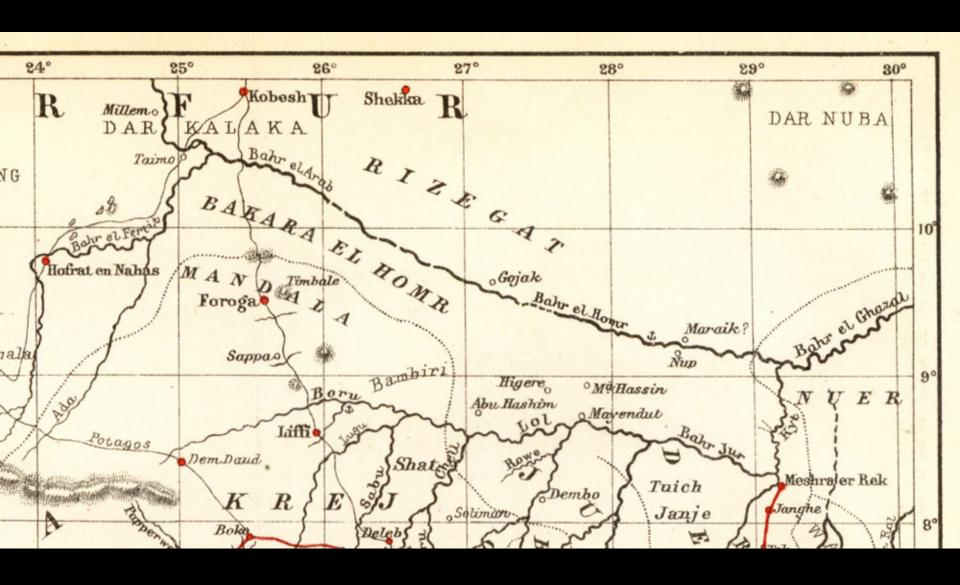


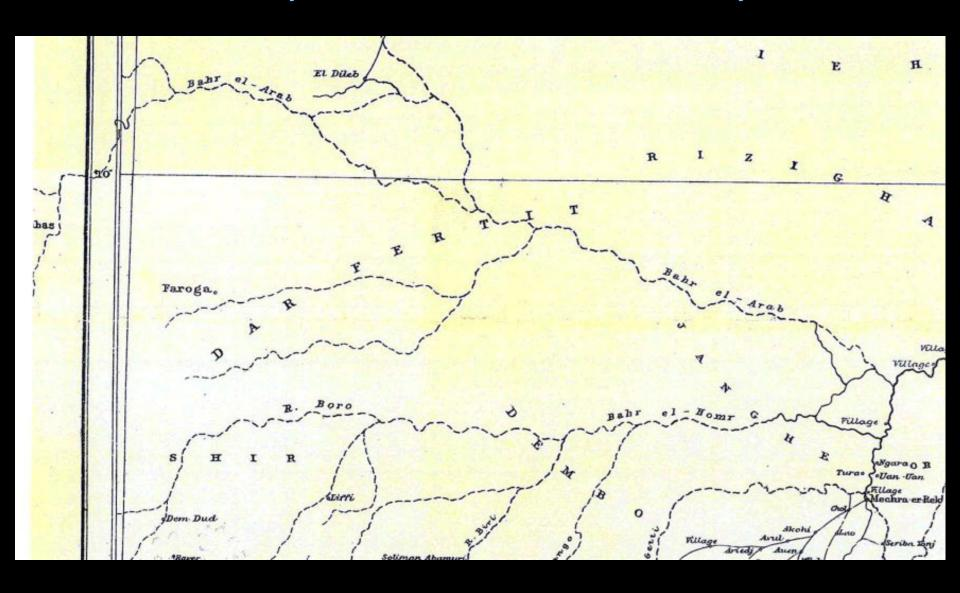
Abyei Protocol to 2004 Comprehensive Peace Agreement: Abyei area = "the area of the nine Ngok Dinka chiefdoms transferred to Kordofan in 1905"

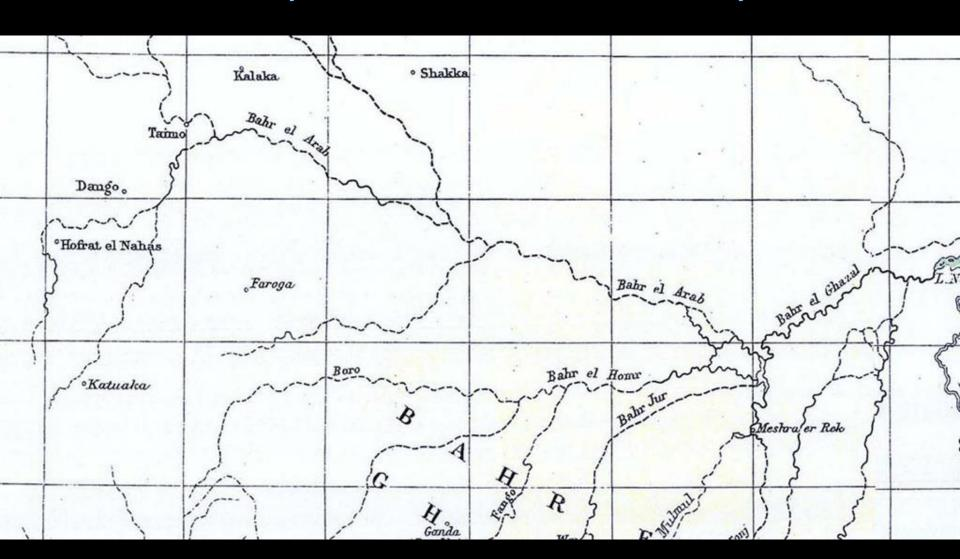
Claims of the Parties

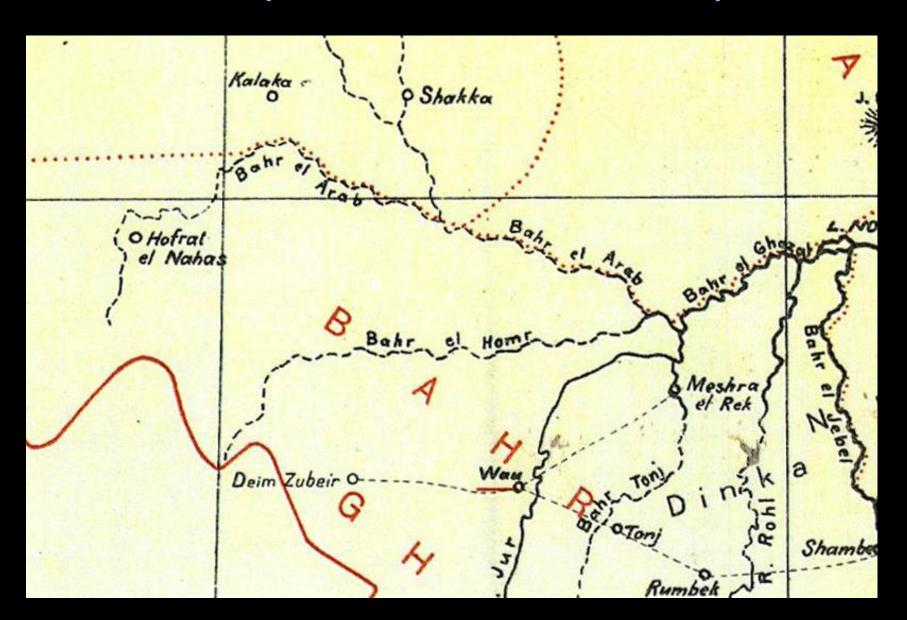


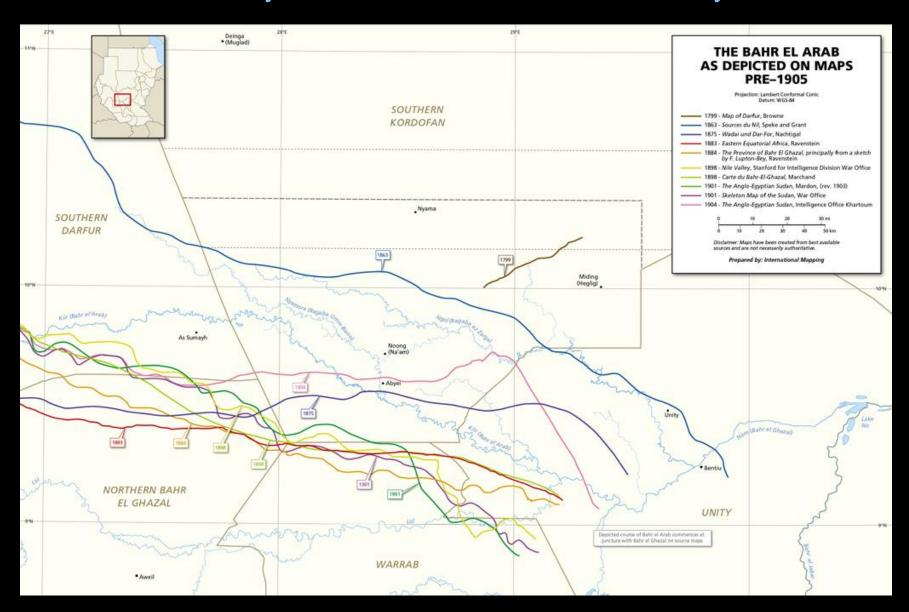




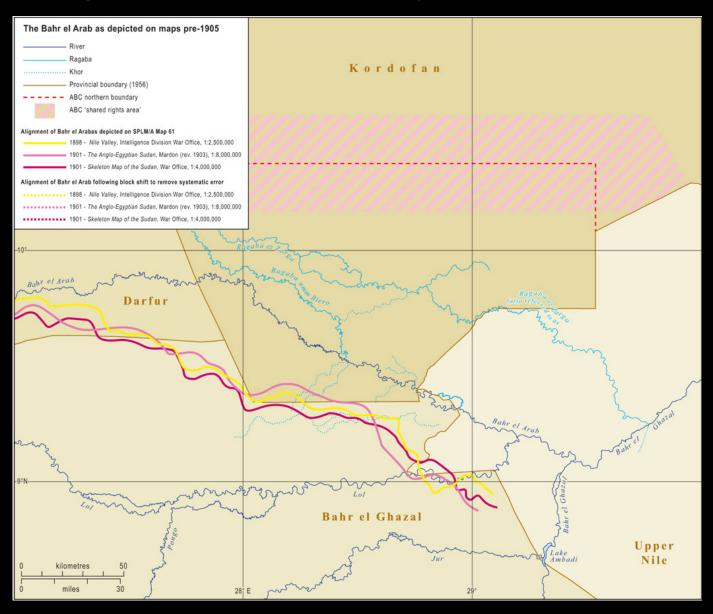




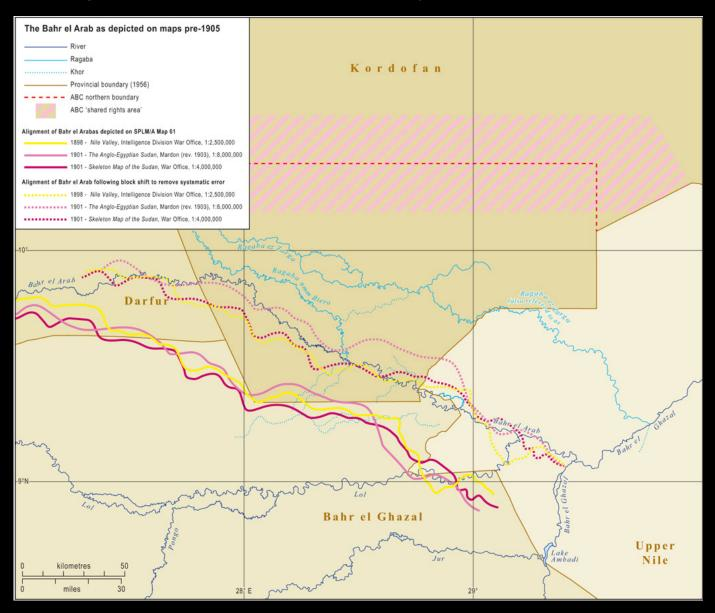




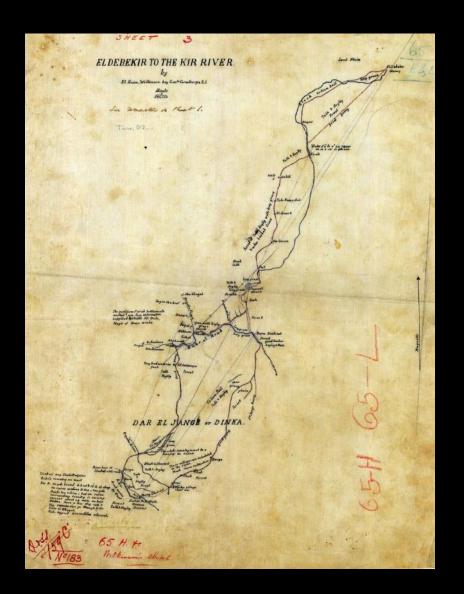
Explaining the pre-1905 'uncertainty' about the Bahr el Arab

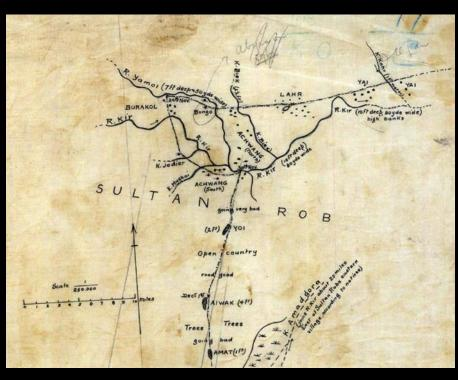


Explaining the pre-1905 'uncertainty' about the Bahr el Arab

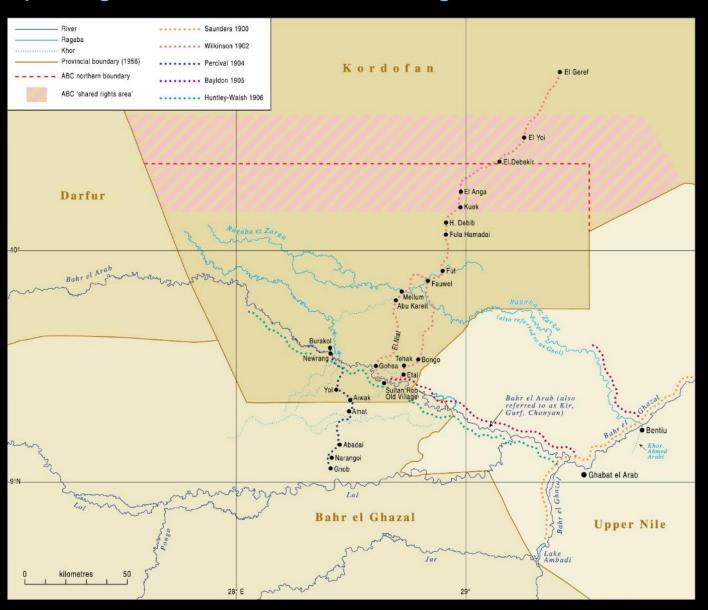


Interpreting the evolution of knowledge of the Bahr el Arab

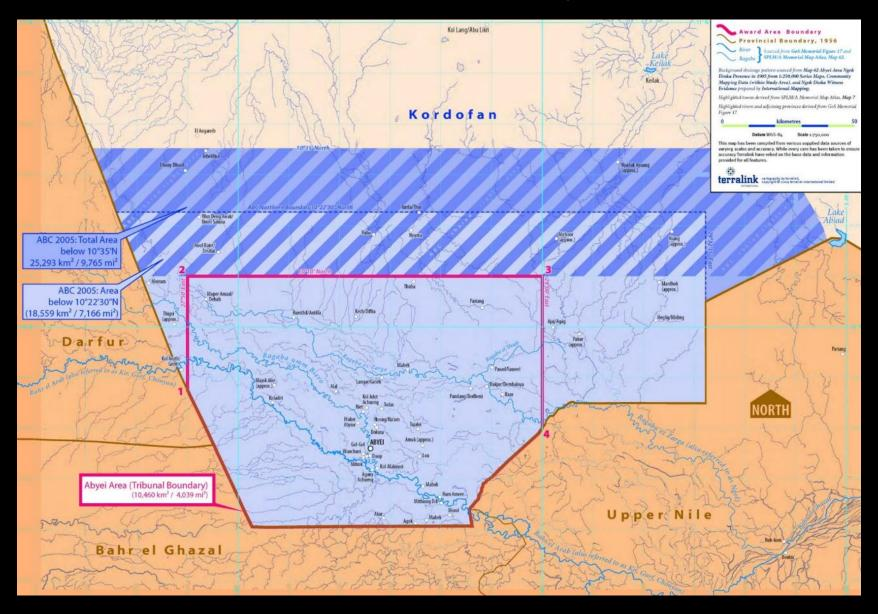




Interpreting the evolution of knowledge of the Bahr el Arab



Comparative map of the Abyei area



Map research is about more than just the map

- What was the purpose the map?
- Who produced it for whom?
- What source material was used to compile the map?
- How widely was it distributed?
- Did anyone comment on the map?
- What are the strengths and weaknesses of the map in the context of the dispute?
- Remember metadata and marginalia

 Title, series, sheet no., publisher, publication date, edition, dates of revisions, scale, other marginal information, archive reference no. etc.

Map research resources

- Government archives
 - National
 - Local
 - Imperial / colonial
 - Survey and hydrographic departments
- International organisation archives, e.g. United Nations
- National and academic libraries (e.g. British Library = 4.5 million maps)
- University collections, e.g. Durham Sudan Archive
- Learned society collections, e.g. Royal Geographical Society
- Business archives, e.g. oil & gas companies
- Personal archives
- World Directory of Map Collections (2000, ed. O. Loiseaux)
 - 714 collections in 121 countries

UK National Archives



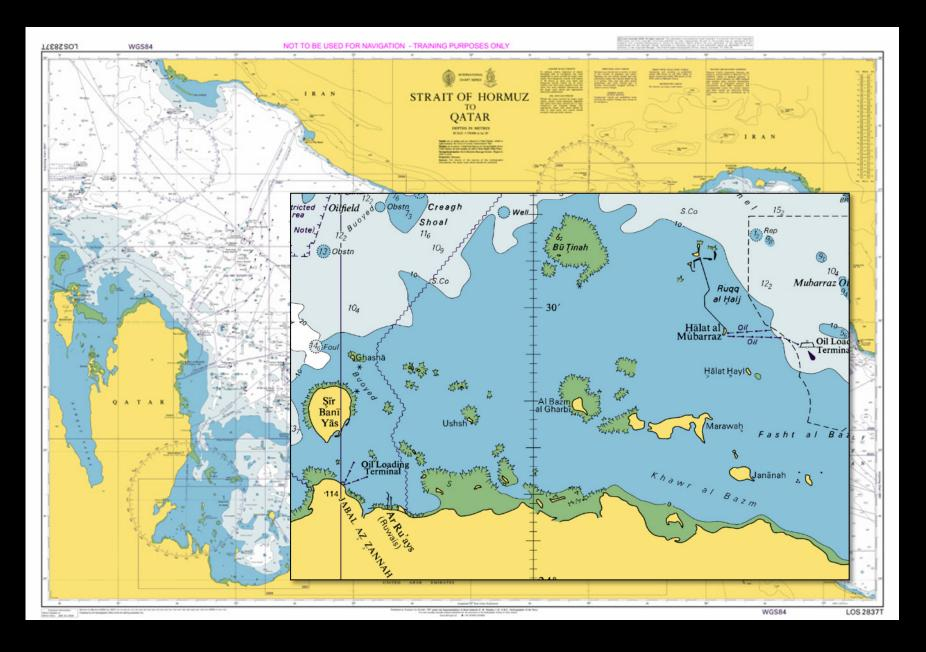




XXXXXX Survey Department archive



Navigational charts

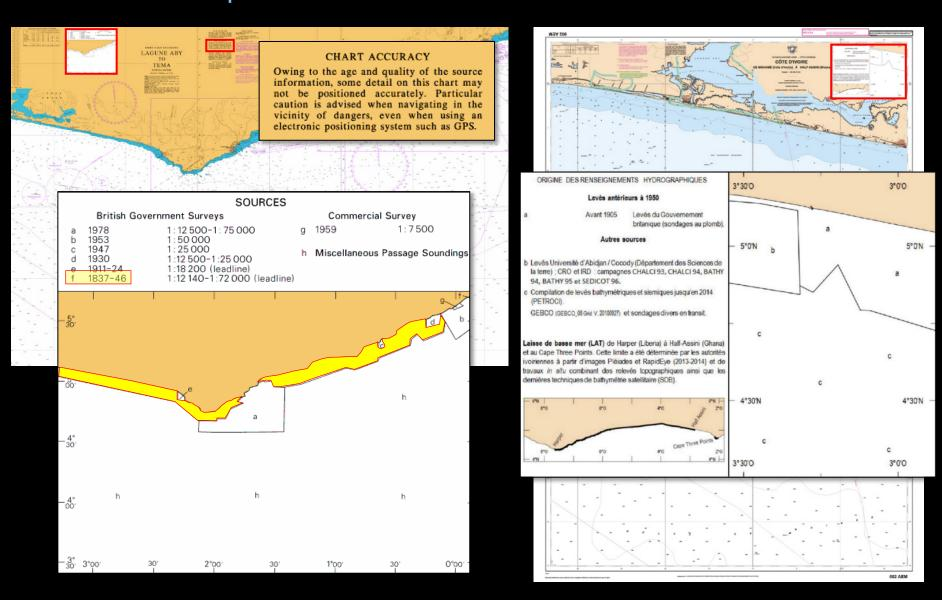


Positional inaccuracies in old charts



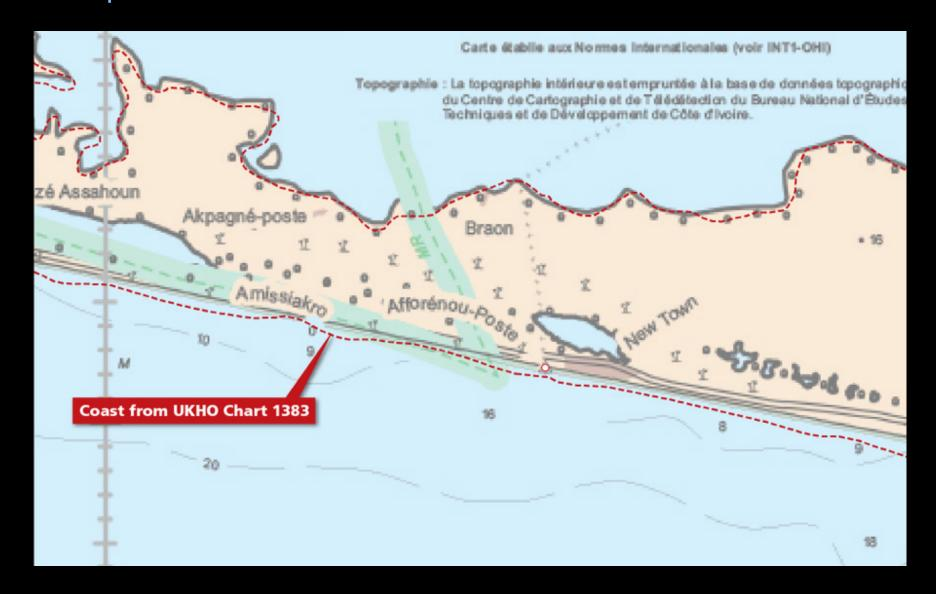
Ghana/Côte d'Ivoire

Comparison between charts BA1383 and A002

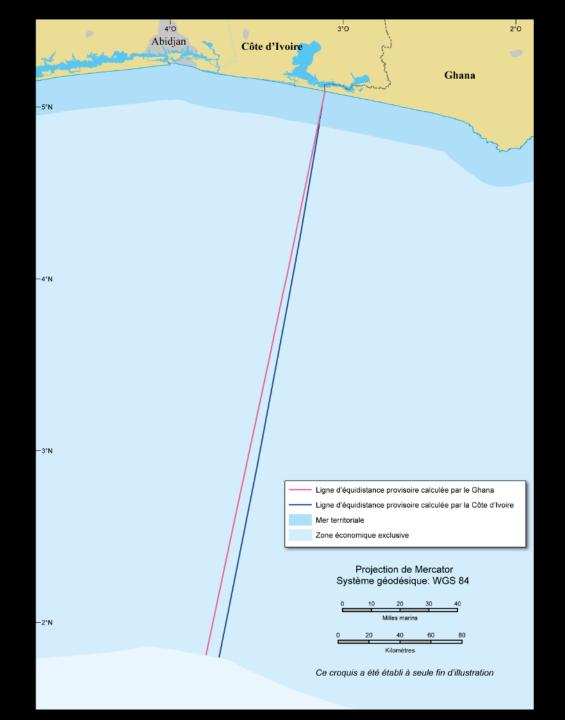


Ghana/Côte d'Ivoire

Comparison between the low-water line on charts 1383 and A002

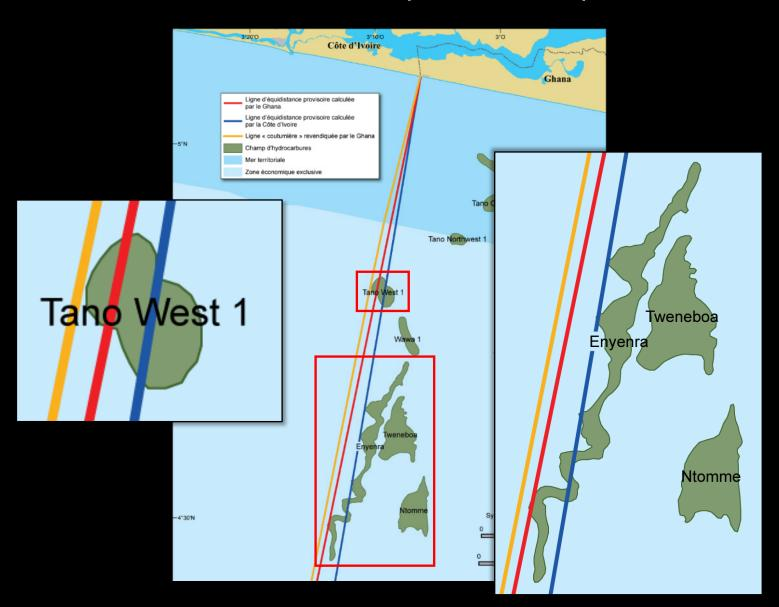


Ghana-Côte d'Ivoire
The parties' provisional
equidistance lines

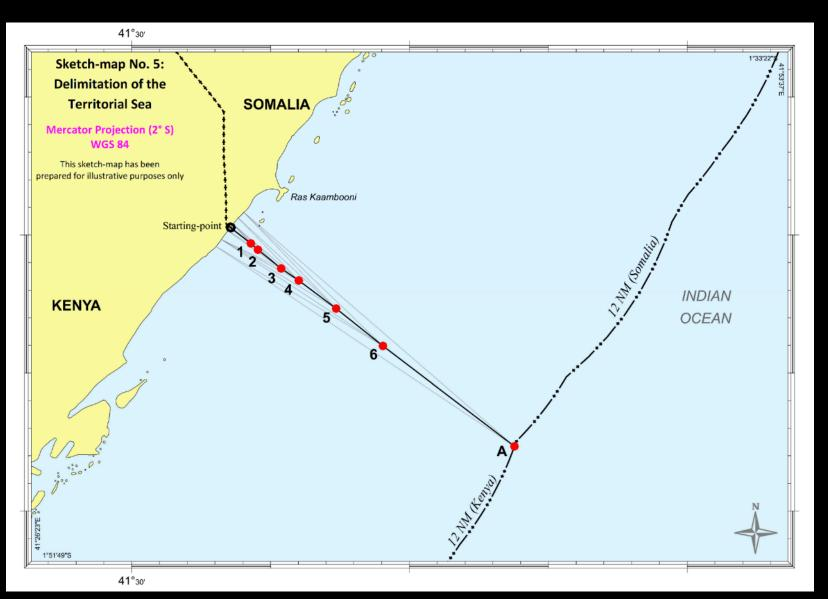


Ghana-Côte d'Ivoire

The concrete effects of the provisional equidistance line

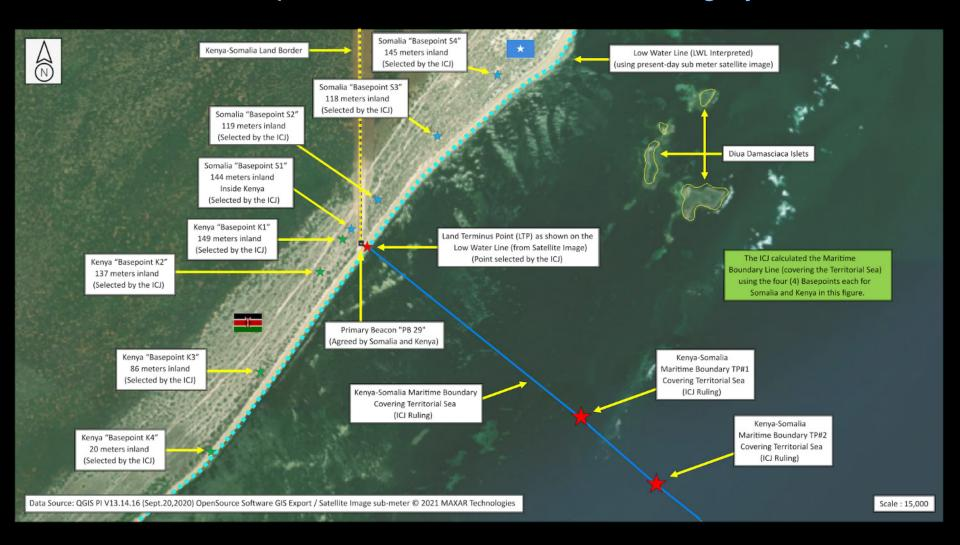


Somalia v. Kenya Delimitation of the territorial sea



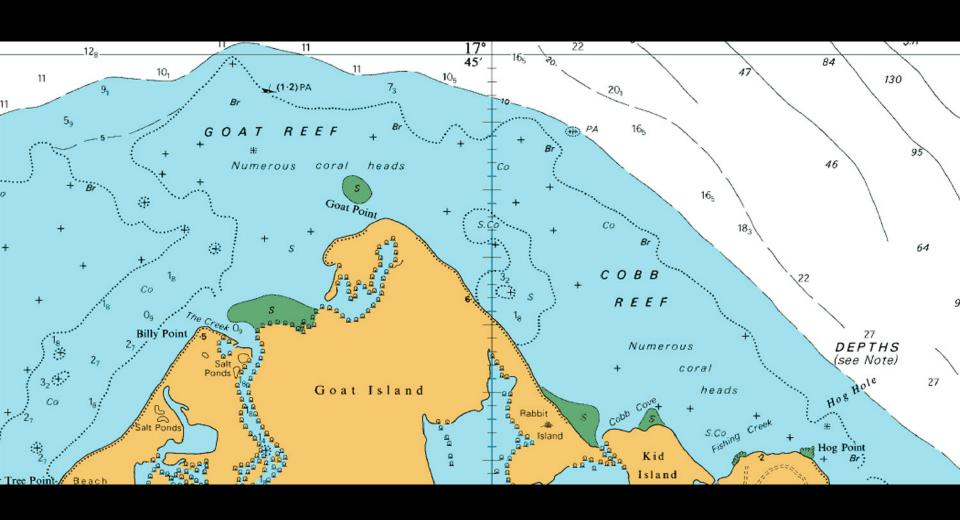
Somalia v. Kenya

Basepoints from charts v. satellite imagery



Using satellite imagery to locate the low-water line

Antigua and Barbuda

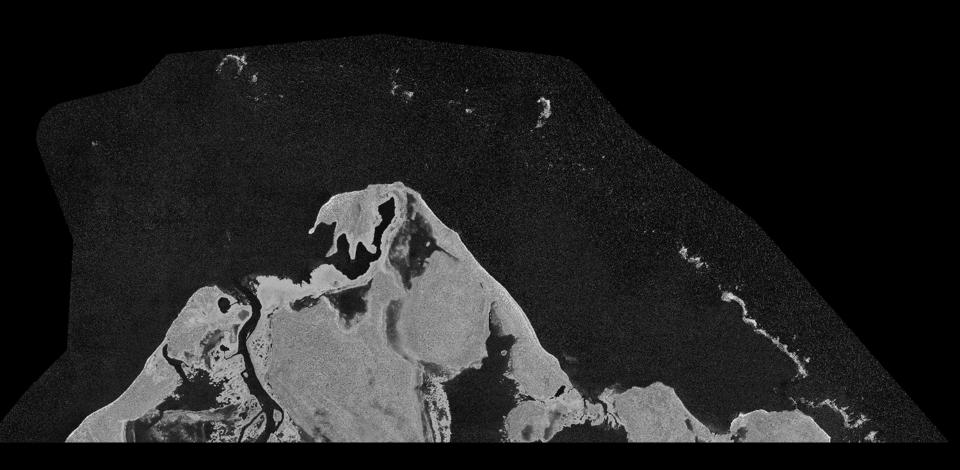


Using satellite imagery to locate the low-water line

Antigua and Barbuda



Using satellite imagery to locate the low-water line Antigua and Barbuda



South China Sea arbitration tribunal's conclusions on satellite imagery evidence

326. As the Philippines correctly notes, satellite imagery is most beneficial when used in conjunction with other evidence, and the Tribunal considers that satellite imagery may be able to disprove the existence of large sand cays or features where the area in question clearly covers with water across a series of images. Additionally, the more far-reaching conclusions advanced by the Philippines regarding the (non-)existence of small sand cays or rocks could perhaps be established with very high-resolution stereoscopic imagery, taken at or near high tide, with in-person observations of tidal conditions taken at a nearby location. Absent such information, however, the Tribunal does not believe that the majority of the conclusions it has been asked to reach concerning the status of features as above or below water at high tide can be drawn on the basis of satellite evidence alone.

Field surveys to identify features permanently above water Nicaragua v. Colombia, "QS32"



QS 32:

14° 22′ 07.2″N; 81° 08′ 31.5″W

Coral 1.505 meters above MSL.

Time 10:25 Date 1 Dec 09

Note the white guano on the rock indicating that it is above water at all times.

Site visits by adjudicators

Bangladesh-India maritime boundary arbitration, 2013













Field research

- Can provide new perspectives on boundary landscape.
- Locate old boundary markers or features mentioned in treaties and negotiations.
- Gather local administration records.
- Assess theories about compilation of maps, travellers' reports, etc.
- Obtain views of local population, especially where oral traditional prevails.

Fieldwork in boundary recovery





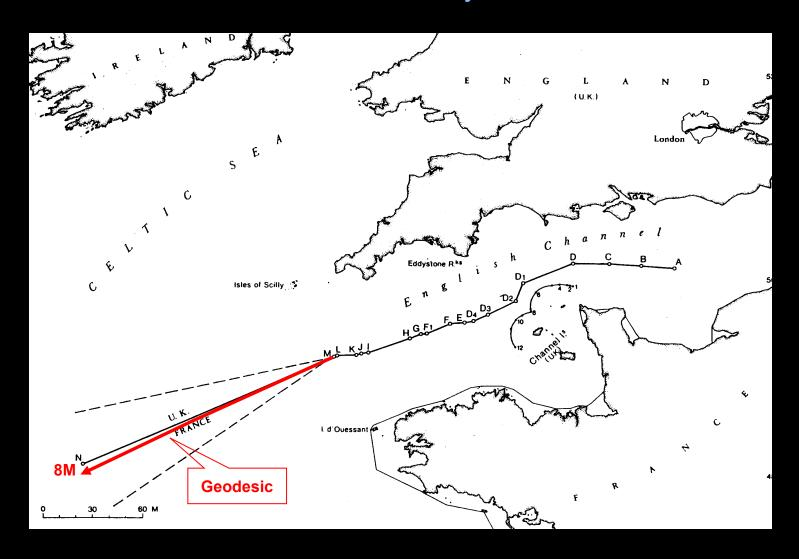




Constructing equidistance lines

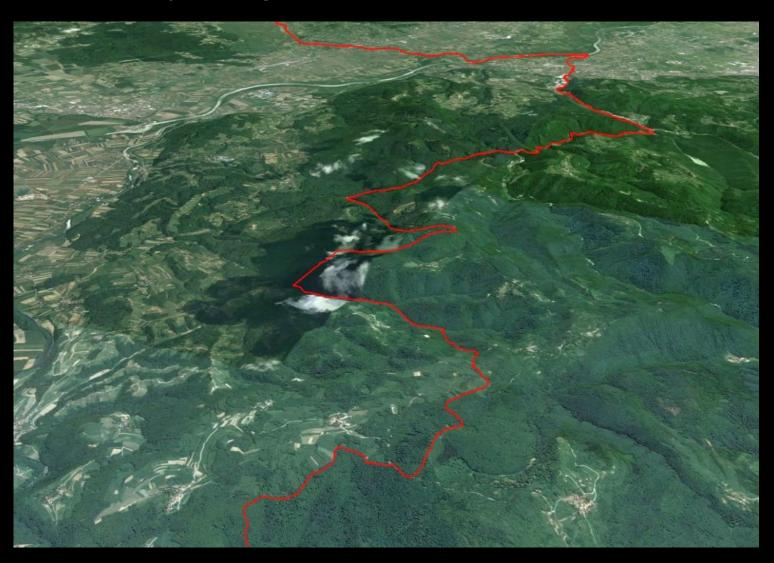


Assessing significance of different 'straight' lines France-UK maritime boundary arbitration, 1977



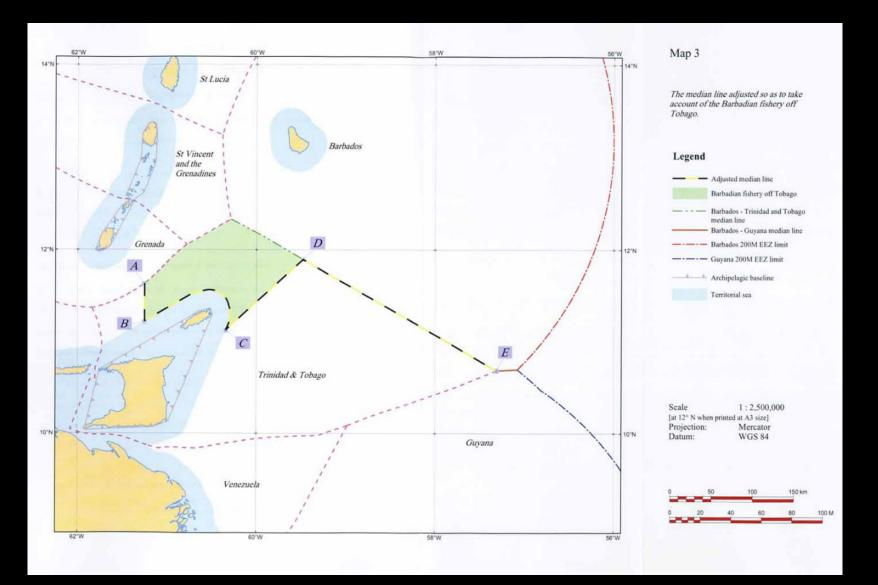
Bringing the landscape alive

3D fly-throughs for landscape visualisation



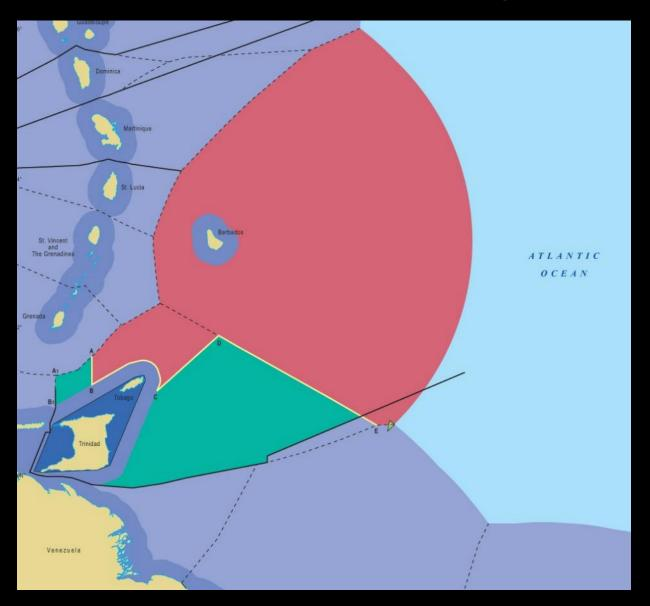
Effective use of colour

Barbados-Trinidad and Tobago

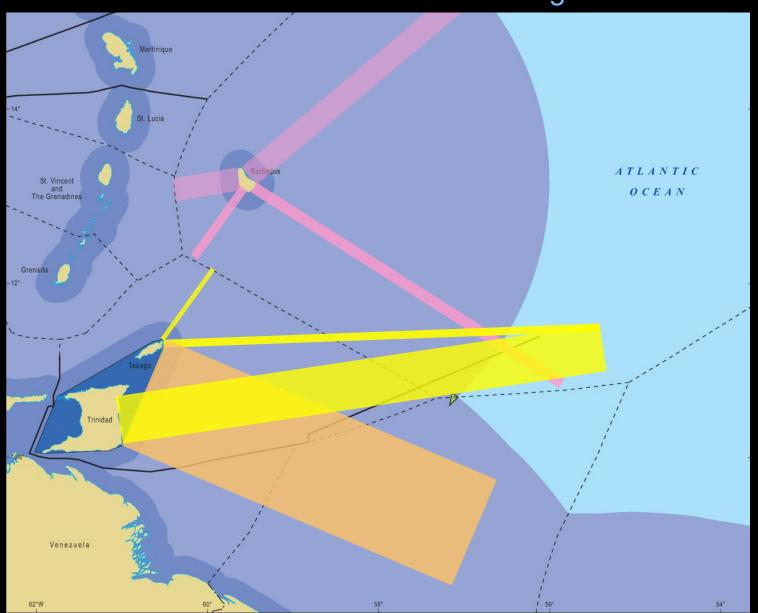


Effective use of colour

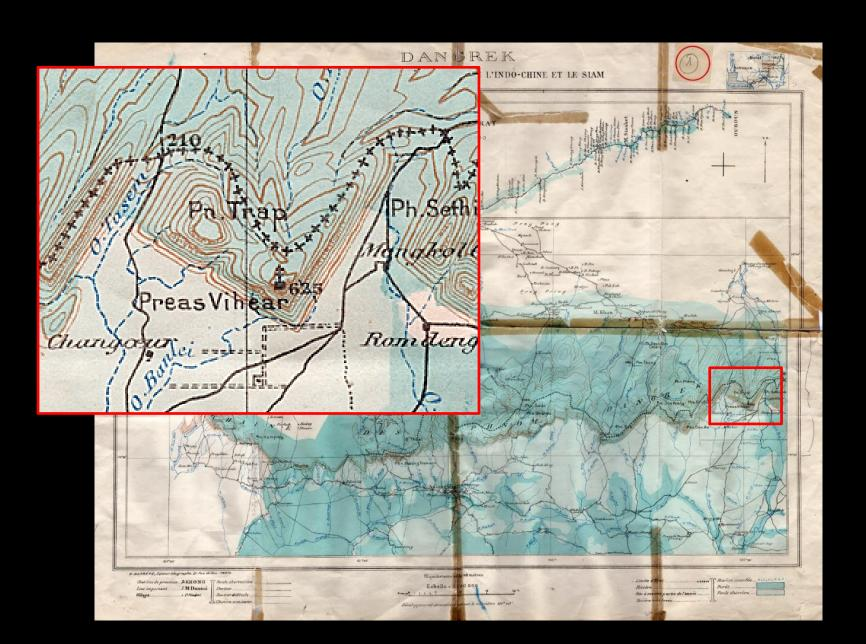
Barbados-Trinidad and Tobago



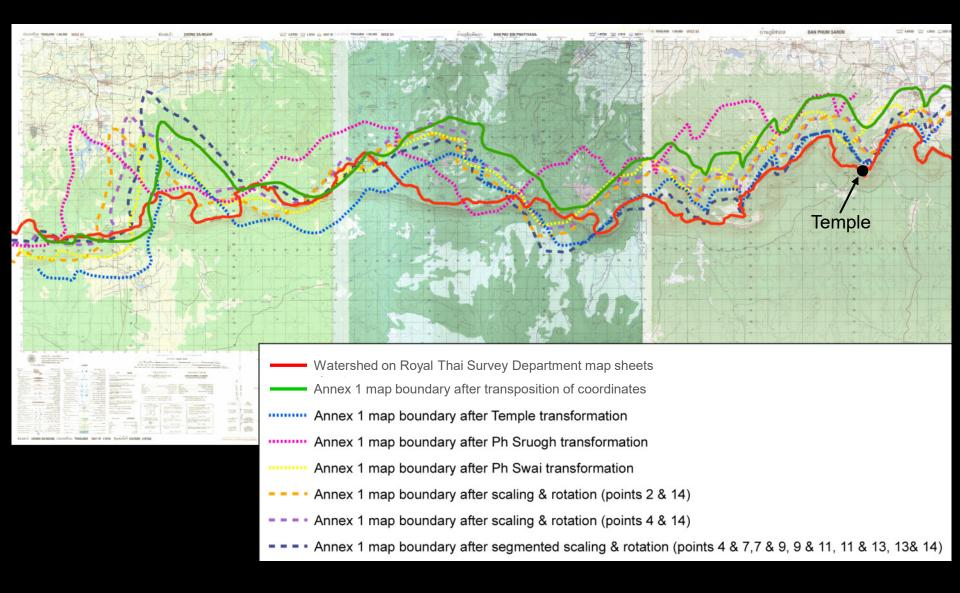
Barbados-Trinidad and Tobago



Annex I to Cambodia's application to the ICJ



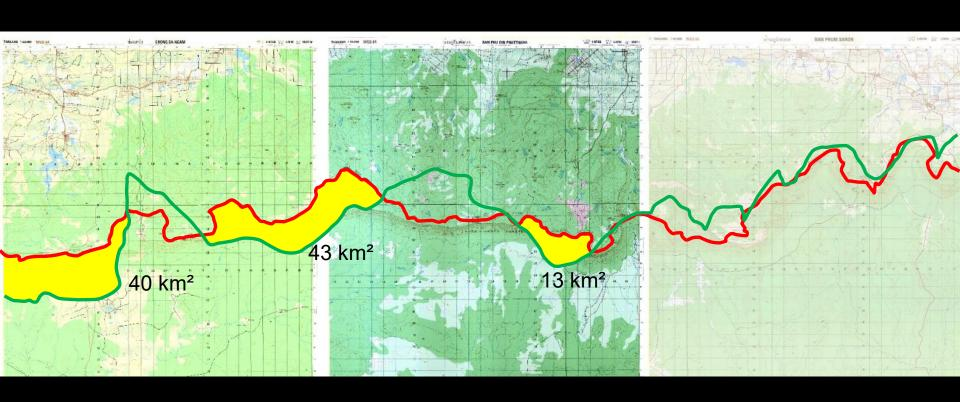
Cambodia v. Thailand



Cambodia v. Thailand



Cambodia v. Thailand



Presenting geographical information: recommendations

- Use experienced map researchers, analysts and cartographers.
- Balance completeness with risk of 'cartographic fatigue'.
- Maps in written pleadings, in separate atlas, or both?
- Make atlas usable and attractive. Highlight all relevant map elements with enlargements, arrows, explanatory text, etc.
- Don't underestimate atlas production time (or cost).
- Well designed illustrative graphics can have a powerful impact

 but avoid gimmicks.
- Use of geographical expert as witness / counsel?

Thank you!



Martin Pratt, Director Bordermap Consulting Ltd 134 Tanner Close SE Airdrie AB T4A 2E8, Canada

+1 403 980 7767 martin.pratt@bordermap.com www.bordermap.com

bordermap consulting

Geographical intelligence for international boundary-making and dispute resolution